

Between Greenbrier and Florida, looking east current conditions



Between Greenbrier and Florida, looking east imagined future




Southeast corner of Wilson & Emerson current conditions




Southeast corner of Wilson & Emerson imagined future



Between Edison & George Mason, looking north *current conditions* 




Between Edison & George Mason, looking north imagined future




Northwest corner of Wilson & George Mason current conditions









Between George Mason & Edison, looking west imagined future






Wilson & Edison, looking north imagined future



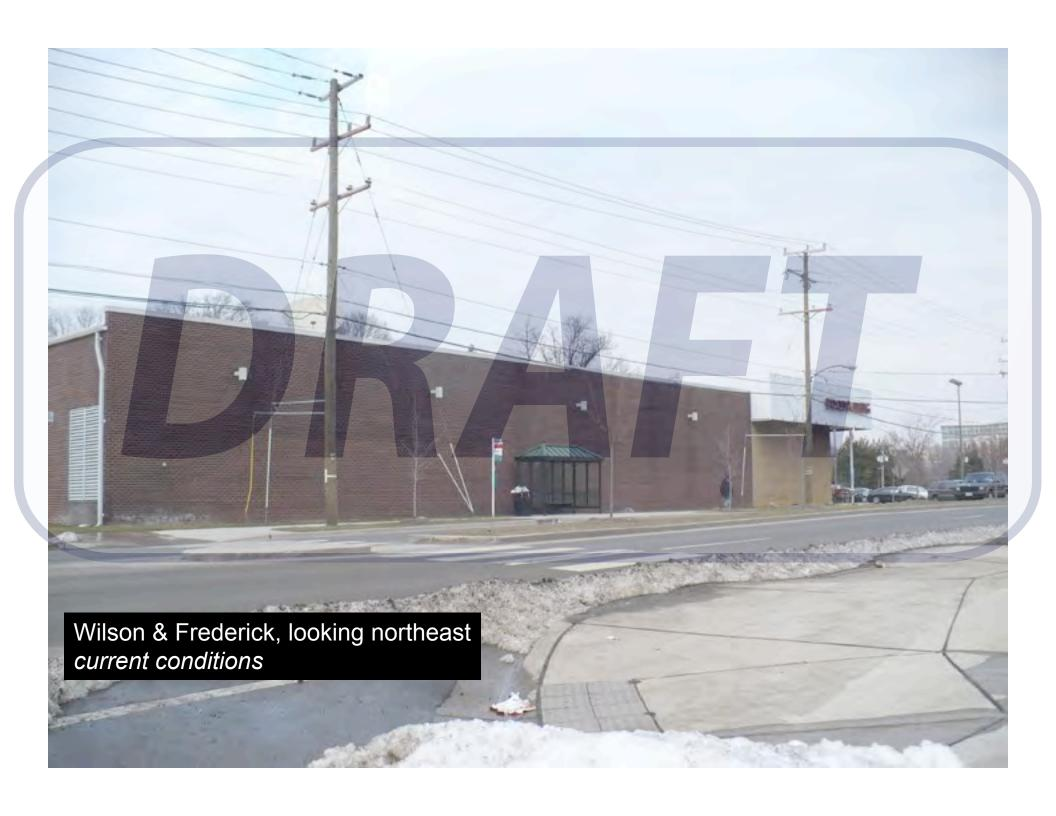


Between Edison & Emerson, looking northeast imagined future






Northwest corner of Wilson & Emerson imagined future





Wilson & Frederick, looking northeast imagined future





Between Edison & Emerson, looking north imagined future



New supermarket roof, looking west



New supermarket roof, looking south

### **Building at Safeway site**

Section through building, looking west

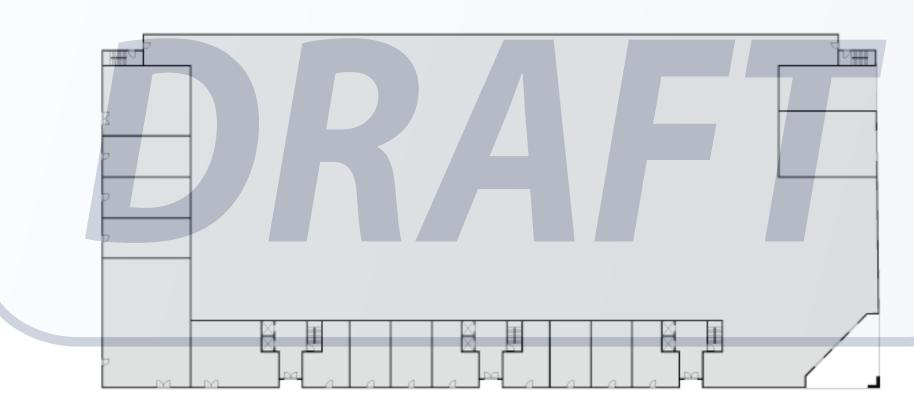




#### Building at Safeway site Ground floor plan





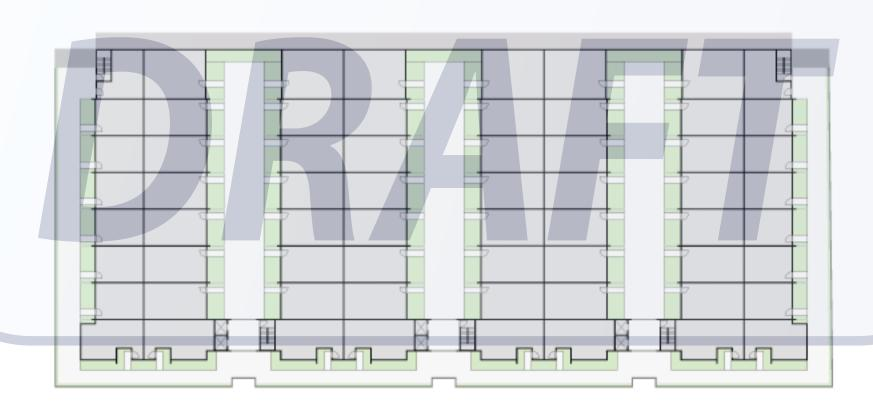


WILSON

# Building at Safeway site Roof plan



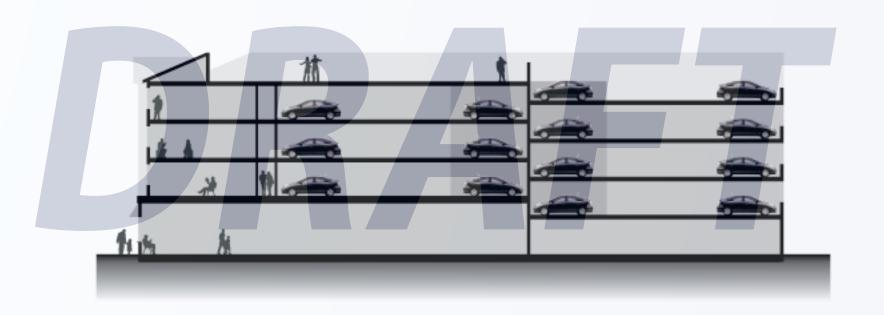




WILSON

#### Building at Wilson & George Mason

Section through building, looking west








#### Building at Wilson & George Mason

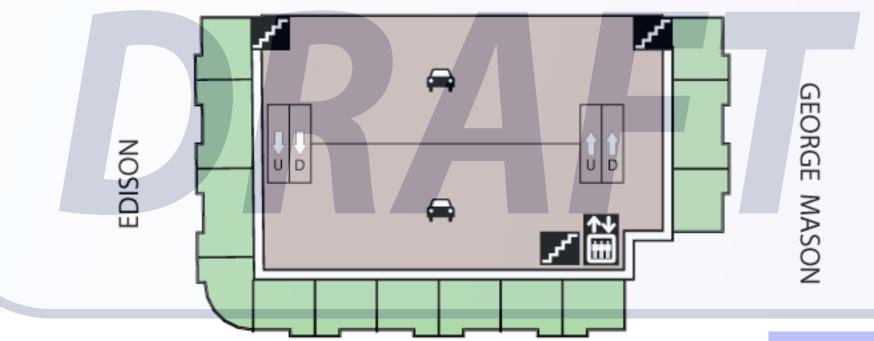
Section through building, looking west







## Building at Wilson & George Mason Floor plan, level 2 - level 4



**WILSON** 





